




Photos 1: Original bank condition prior to wall construction.

Photos 2: Unpermitted stone wall constructed along bank (8.10.20).







Photos 3 & 4: Current bank condition after snowmelt (3.21).



Photo 5: Yellow arrow indicates original Bank toe of slope. Red lines indicate approximate newly proposed toe of slope of restored bank.