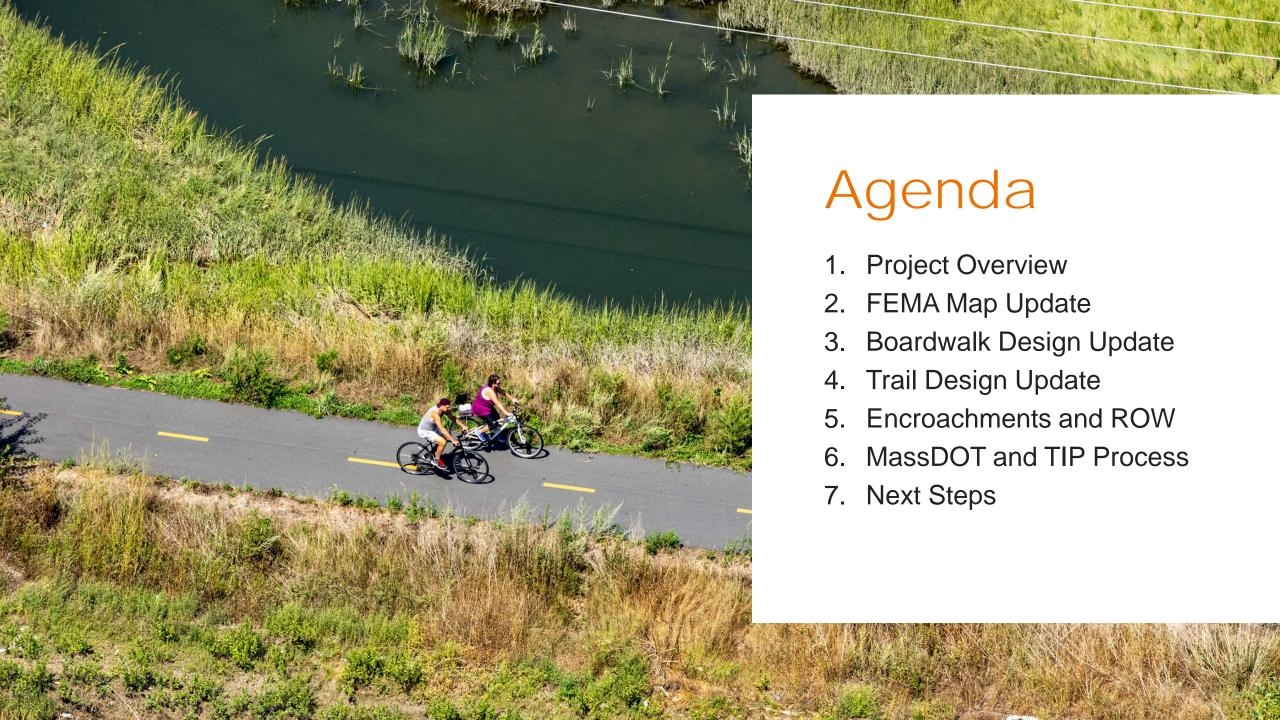
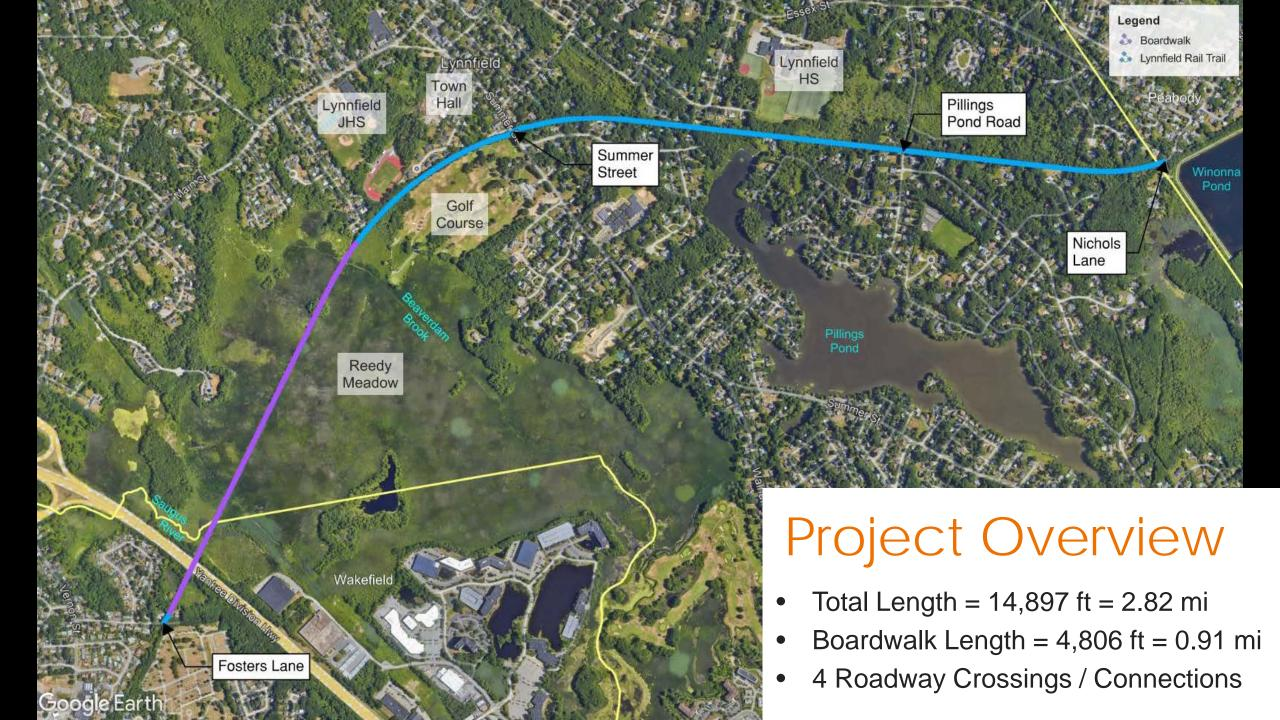


Town of Lynnfield Lynnfield Rail Trail

Project Update January 30, 2024







Floodplain and Floodway

FEMA Map Update


- Preliminary Maps Released by FEMA in May 2023
- Floodplain Elevation increased from 73' to 75.1'
- Floodway present at Saugus River and Beaverdam Brook (EL 76.1)
- Boardwalk Design based on Floodway Elevation
- Additional Hydraulic Analysis required to Confirm Boardwalk Design



FEMA Design Implications

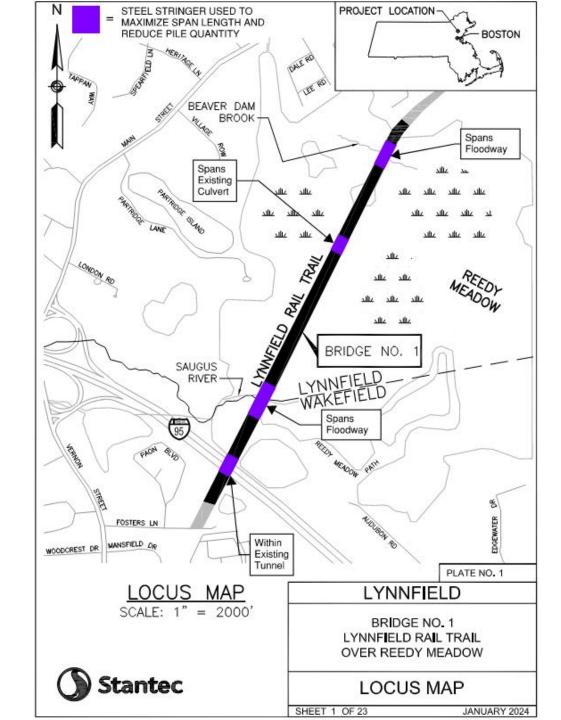
FEMA Map Update

- Added 310' of Boardwalk through I-95 Underpass
 - Able to reduce boardwalk overall by 234' from prior design
- Evaluated building trail at-grade:
 - At-grade would exceed wetland impact threshold
 - At-grade would either significantly impact floodplain or flood periodically
 - MassDOT was not receptive to this approach due to climate resiliency



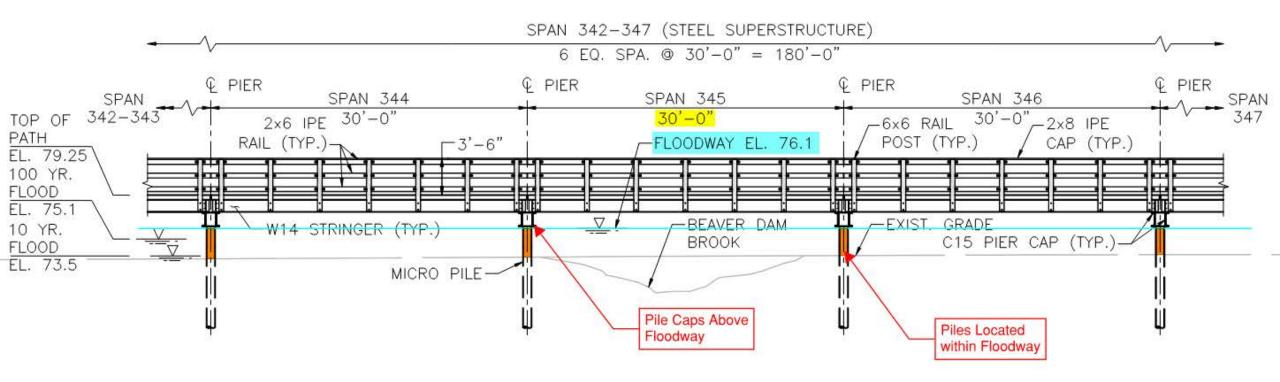
Boardwalk Design

- Boardwalk Elevation set at 79.25, above Floodway
- Evaluated:
 - Steel Stringer
 - Timber Stringer
 - Combination Steel and Timber Stringer (Preferred)
- Bridge Type Selection
 Submitted on 1/26/2023



Boardwalk Profile at Floodway

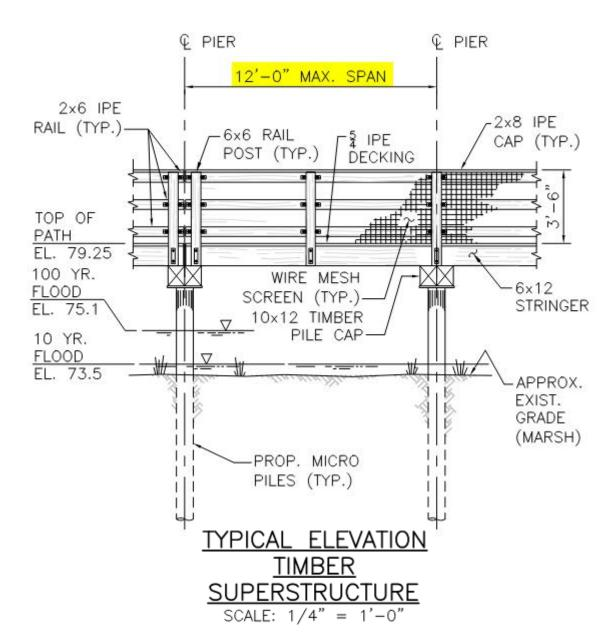
Boardwalk Design Update



PARTIAL ELEVATION AT BEAVER DAM BROOK

SCALE: 1/8" = 1'-0"

Boardwalk Profile Outside of Floodway



Micropile Installation

- Micropiles used across all bridge alternatives
- Smaller installation equipment, ideal in confined areas
- Small dia. pipes (5"-12") drilled and filled with concrete and reinforcing







Steel Stringer Example





Timber Stringer Example





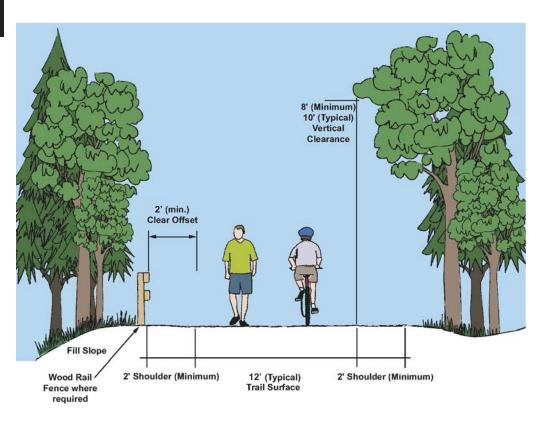
Future Considerations

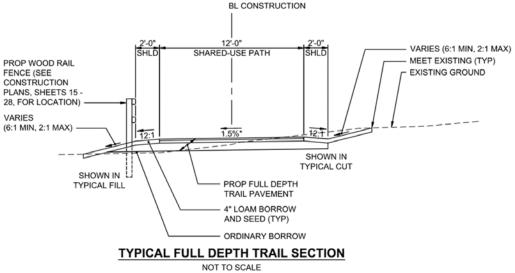
- Include Overlooks / Bump-Outs on Boardwalk for Wildlife Observation
- Collection of Geotech Information
- Completion of Hydraulic+ Geotechnical Report





Trail Design Parameters

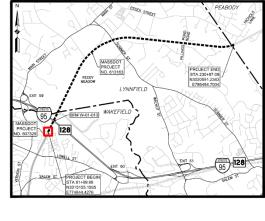


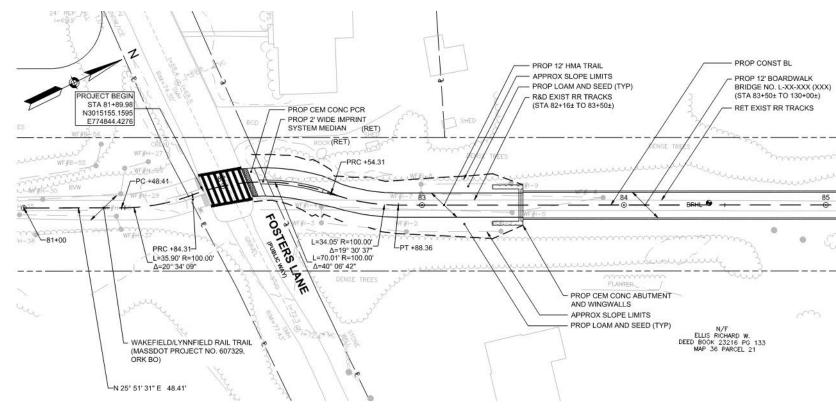


- Trail Width = 12'-0"
- Shoulder Width = 2'-0"
- Offset to Obstructions = 2'-0"

Fosters Lane Crossing

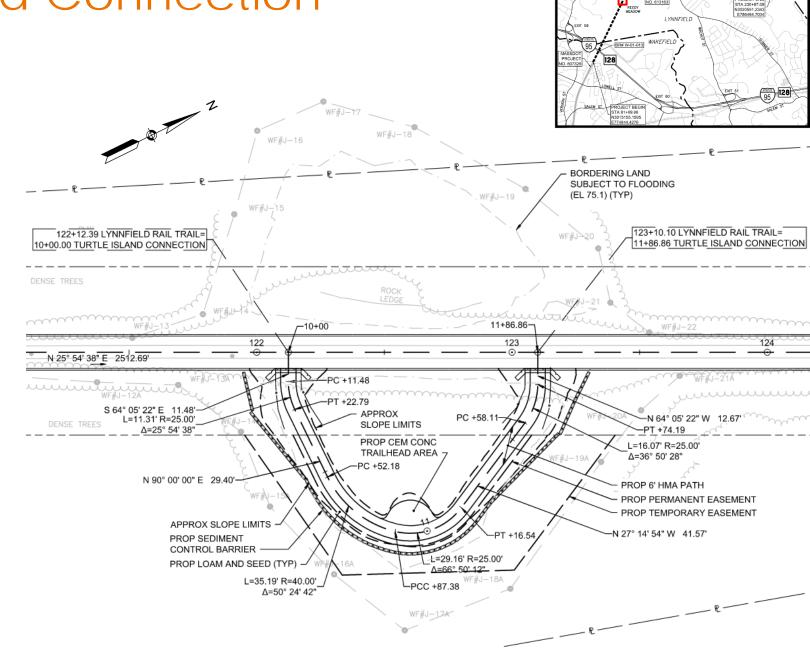
- Beginning of Path
- Crossing of Fosters Ln to Connect to Wakefield
- Signs and Pavement Markings
- Boardwalk Starts ~150' from Roadway at Wetland Limit





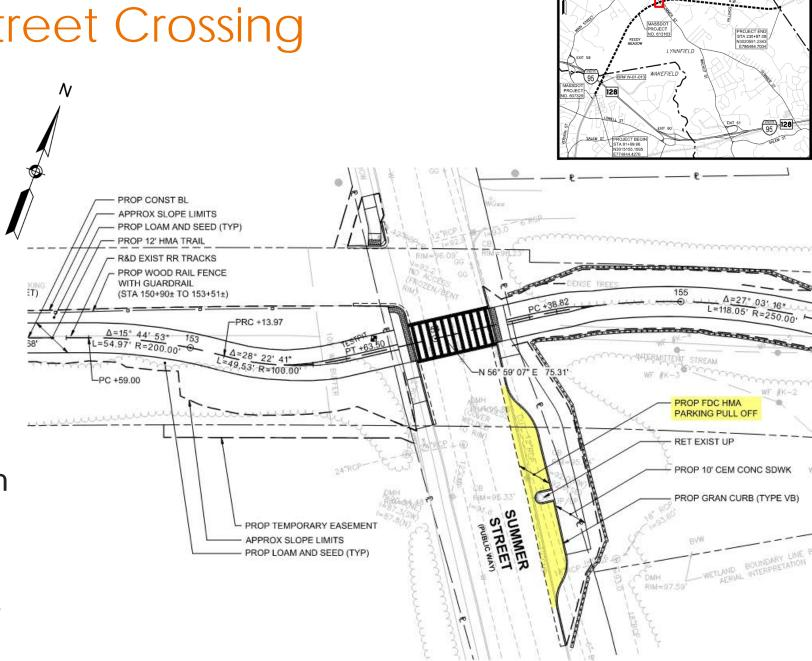
Turtle Island Connection

- Path Connection along East side of Turtle Island
- 6-ft Wide Loop Walkway
- Area for Seating or Kiosk



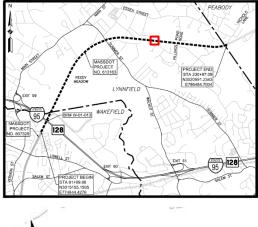
Summer Street Crossing

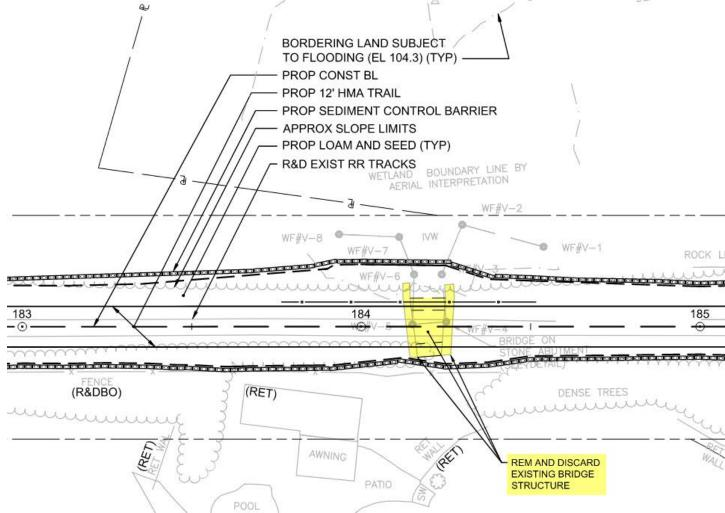
- Revised alignment to gain offset to church driveway
- Rectangular Rapid Flashing Beacon
- Signs and Pavement Markings
- New Wheelchair Ramps both Sides of Street
- Parking Pull-Off for 2 Cars, marked for Handicap Access



Cattle Crossing Structure

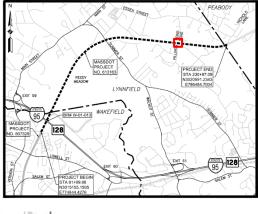
- Former Railroad Structure no Longer Serves its Purpose
- Structure will be Removed and Filled In

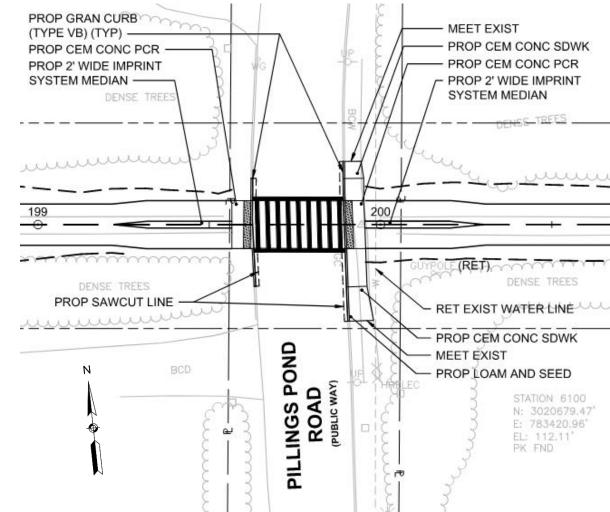




Pillings Pond Road Crossing

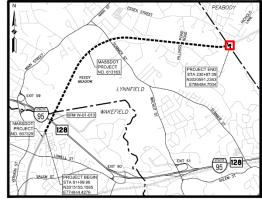
- New Wheelchair Ramps both Sides of Street
- Signs and Pavement Markings
- Evaluate Sight Distance at the Crossing

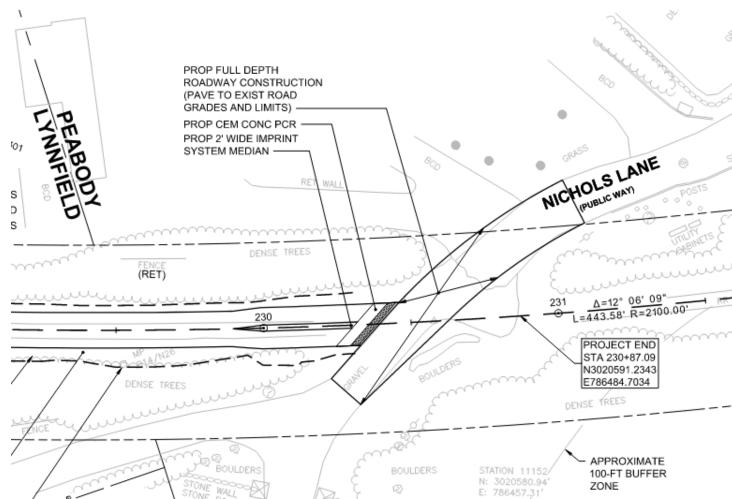




Nichols Lane Connection

- End of Path
- Path Extended from Town Line to Nichols Lane
- Paving a Section of Nichols Lane that is Currently Gravel





Future Considerations

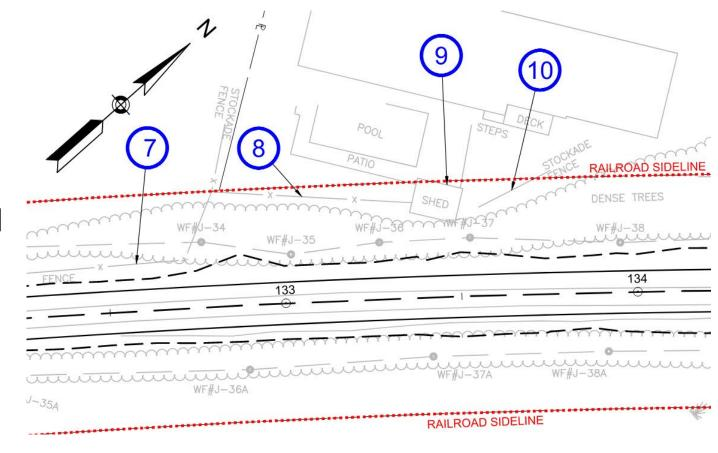
- Connections to Middle School and High School
- Finalize design of parking on Summer Street
- Evaluate Crossing Treatments at Pillings Pond Road



Trail Encroachments

Encroachments and ROW

- MassDOT will require encroachments removed or licensed
- Encroachments have been identified in a table and corresponding plan
- 37 Encroachments have been ID'd on 21 different properties so far
- Coordination meeting needed with MassDOT ROW



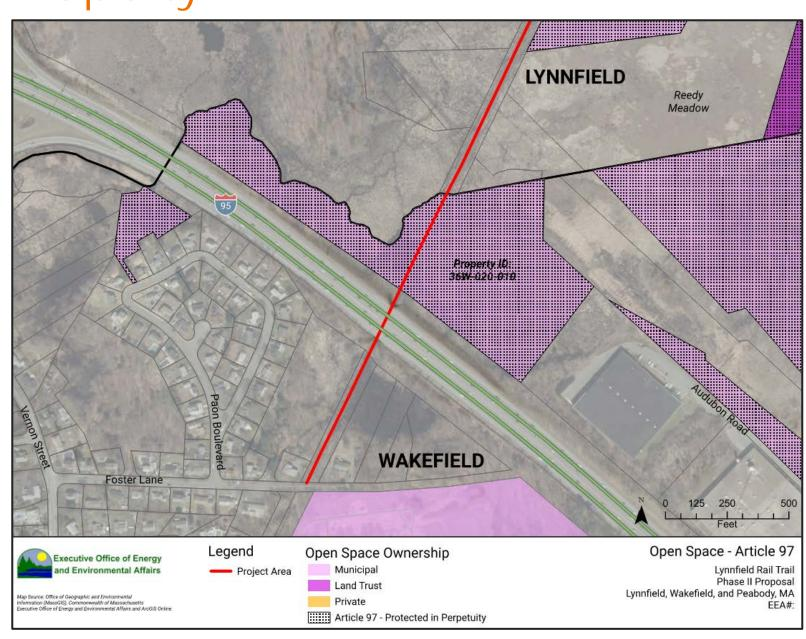
PEV DATED 11/1/2023

PROJECT FILE NO. 813183 LTNNFIELD KAIL TRAIL - WAREFIELD, LTNNFIELD, & FEABOUT - LIST OF CORRIDOR ENCROACHMENTS										
ENCROACHMENT NO.	PROPERTY OWNER	воок	PAGE	PROPERTY LOCATION INFORMATION PROPERTY ADDRESS	RR BL OFFSET		ADDITIONAL NOTES	IMPACT W/PROPOSED TRAIL	EXISTING EASEMENT	ENCROACHMENT DISPOSITION
·	PROPERTY OWNER	BOOK	FAGE	PROFERIT ADDRESS	OFFSEI			W/FROFOSED IRAIL		
7	CARD DANIEL M, T/E CARD TERI L BOTICELLI, T/E	36370	584	3 FORD AVENUE	LEFT	FENCING		RETAINING WALL	NOT ANTICIPATED	TBD
8	MCQUEEN PHILIP J., T/E MCQUEEN DEANNA M., T/E	27917	562	1 FORD AVENUE	LEFT	FENCING		NONE	NOT ANTICIPATED	TBD
Q	MCQUEEN PHILIP J., T/E MCQUEEN DEANNA M., T/E	27917	562	1 FORD AVENUE	LEFT	SHED		NONE	NOT ANTICIPATED	TBD
10	MCQUEEN PHILIP J., T/E MCQUEEN DEANNA M., T/E	27917	562	1 FORD AVENUE	LEFT	FENCING		NONE	NOT ANTICIPATED	TBD

Article 97 Property

Encroachments and ROW

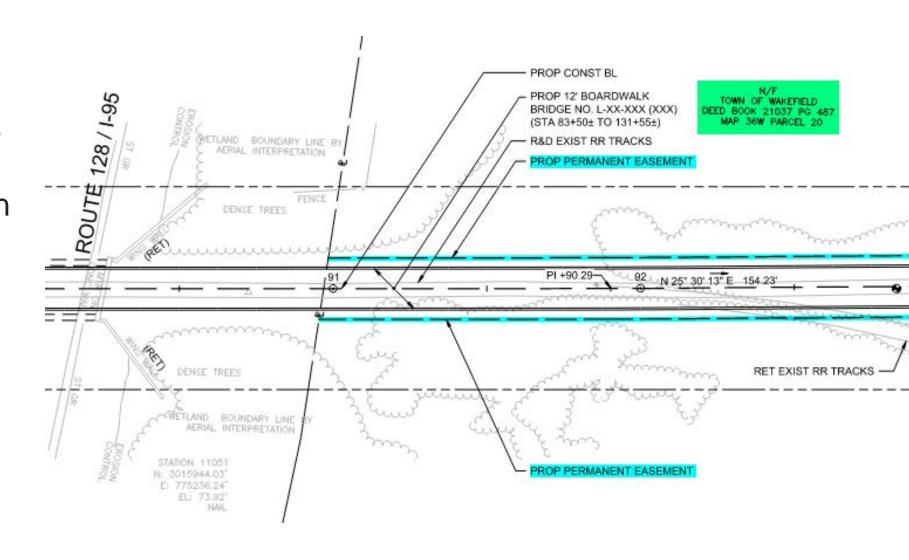
- Town of Wakefield
 Conservation
 Commission appears to
 own former RR corridor
 between I-95 and the
 Town Line
- Land is listed as protected by Article 97 in state database
- Property deed indicates "for conservation purposes only"



Right-of-Way (ROW)

Encroachments and ROW

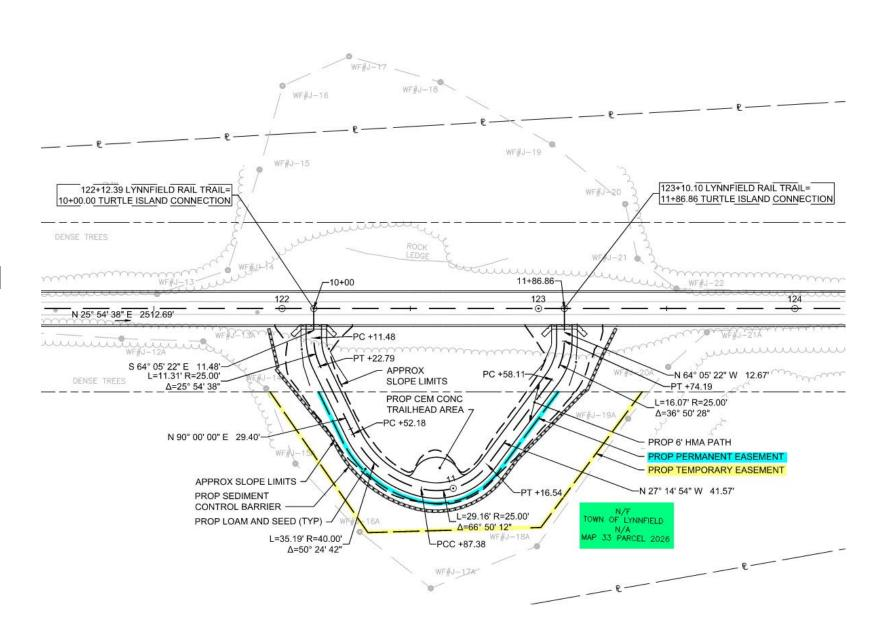
 Permanent Easements on Town of Wakefield Parcel (Protected Open Space)



Right-of-Way (ROW)

Encroachments and ROW

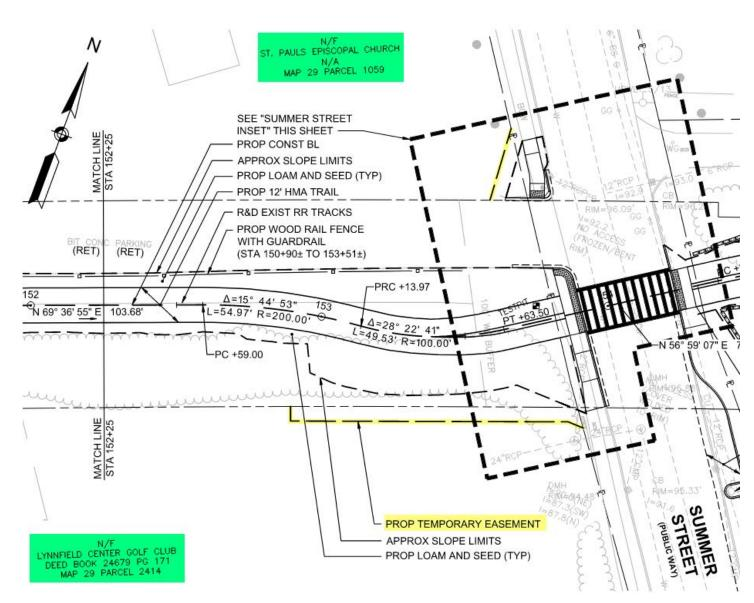
Permanent Easements
on Town of Lynnfield
Property for Turtle Island
Connection



Right-of-Way (ROW)

Encroachments and ROW

 Temporary Easement required for grading and seeding at Golf Course and St. Paul's Church



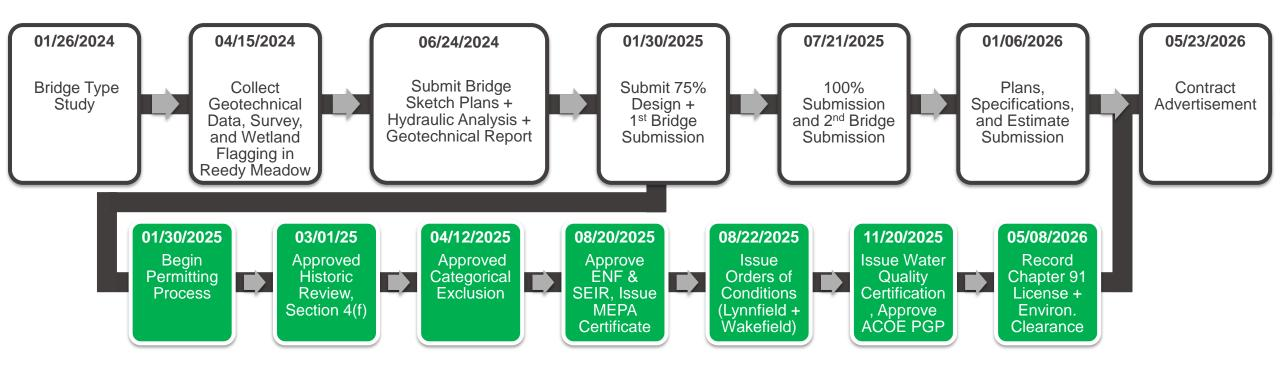
MassDOT Project Number (613163)

- A new MassDOT Project Number was assigned for the Lynnfield Rail Trail: 613163
- Old MassDOT Project Number is still in use for Wakefield Rail Trail (607329)
- MassDOT Project Info can be found here:
 - https://hwy.massdot.state.ma.us/projectinfo/ projectinfo.asp?num=613163

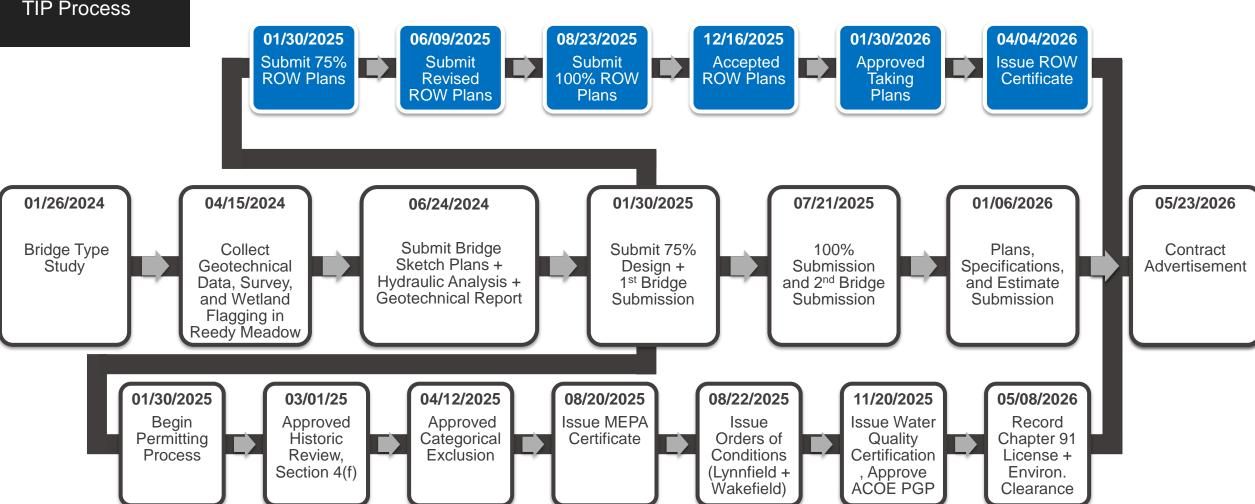
Project Milestones - Design



Project Milestones - Permitting



Project Milestones – Right-of-Way



MassDOT and TIP Process

05/23/2026 Contract Advertisement

TIP Funding

- Old MassDOT Project (607329) has \$24.5M in TIP funding across 2027-2028
- New MassDOT Project (613163) has no TIP funding currently, planned to be added
- Revised Preliminary Estimate at \$36.2M (2028)
- Design Schedule shows Advertising in FY 2026
- MassDOT evaluating projects from 2024 to 2029
- MassDOT's Upcoming TIP Readiness Days will likely determine the TIP Year

Upcoming Work

- Clearing through Reedy Meadow
 - February + March
- Geotechnical, Survey, and Wetland Flagging work to follow clearing
 - March + April
- MassDOT's TIP Readiness Day
 - Date is TBD
- Schedule Early Coordination Meeting with MassDOT ROW
 - Stantec to coordinate through MassDOT PM
- Advance Structural Design of Boardwalks after MassDOT's Type Study Review
 - Expecting comments from MassDOT by 2/25/2024
- Evaluate Environmental Impacts
 - Begin in March + April after final survey received
- Future Coordination with Town on:
 - Boardwalk Overlooks
 - Connections to Middle School and High School
 - Summer Street Parking Area



